

# West Seattle and Ballard Link Extensions







### Agenda

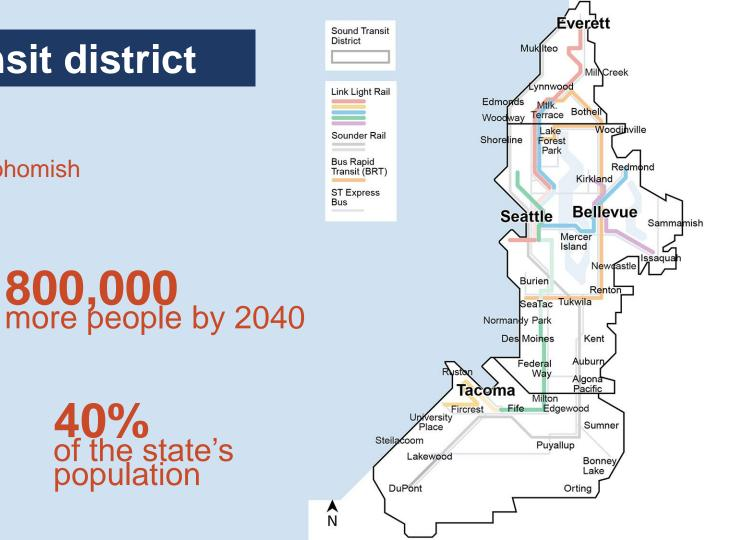


West Seattle and Ballard Link Extensions

# **Sound Transit district**

**40%** of the state's population

**3** counties: King | Pierce | Snohomish



More than 3 million residents


**51** cities

# Meeting growing demand

Source: Sound Transit ridership reports, service implementation plan and financial plan.







### Station openings in 2016

1558

5.



FLIK

#### Capitol Hill

5

University of Washington

Angle Lake

#### Link Light Rail Ridership Up



\*University of Washington Station

### System expansion

Sound Transit's system expansion means every few years new light rail, bus rapid transit and commuter rail stations open throughout the region, providing fast, reliable alternatives to congested roads



More information on each project: www.soundtransit.org/system









- University of Washington, Capitol Hill, Downtown Seattle, Sea-Tac Airport, Angle Lake
- Tacoma Dome to Theater District



#### Sounder rail

- Everett to Seattle
- Lakewood/Tacoma to Seattle
- **ST Express bus** 
  - 27 regional bus routes

N

Bus



• U District, Roosevelt, Northgate



N







 Tacoma Link to Martin Luther King/South 19th St

**SoundTransit** 

N

Bus





• Mercer Island, Bellevue, Spring District, Redmond (Overlake)

**SOUNDTRANSIT** 



 Sounder south parking and access improvements





# 🛱 Light rail

- Shoreline, Mountlake Terrace, Lynnwood
- SE and Downtown Redmond
- Kent/Des Moines, Federal Way

# Bus

- I-405 BRT Lynnwood to Burien
- SR 522 BRT Shoreline to Bothell
- North Sammamish park-and-ride

### Sounder

 Sounder north parking and access improvements







- Alaska Junction, Avalon, Delridge
- South Federal Way, Fife,

East Tacoma, Tacoma Dome

Bus









- NE 130th St
- South Graham St
- South Boeing Access Rd







• Ballard, Interbay, Smith Cove, Seattle Center, S. Lake Union, Denny, Midtown

Bus





Bus

N

#### 2036



 Everett, SR 526/Evergreen, **Everett Industrial Center, Mariner,** Ash Way, West Alderwood Mall



#### Sounder

- DuPont and Tillicum
- Sounder south capacity and access improvements completed





Bus

N

#### 2039



 Tacoma Link - Martin Luther King/South 19th St to Tacoma **Community College** 







• South Kirkland, Richards Road, Eastgate/Bellevue College, Issaquah

N

Bus



# **Regional Link light rail expansion**



By 2041:

#### 116+ miles

80+ stations

16 cities connected

### West Seattle and Ballard Link Extensions

### **West Seattle Link Extension**



#### **Project Highlights:**

- Opening 2030
- Length: 4.7 miles
- 4 elevated stations at SODO, Delridge, Avalon and Alaska Junction; one atgrade station at Stadium

**SoundTransit** 

 New rail-only fixed span crossing of the Duwamish River

## **Ballard Link Extension**

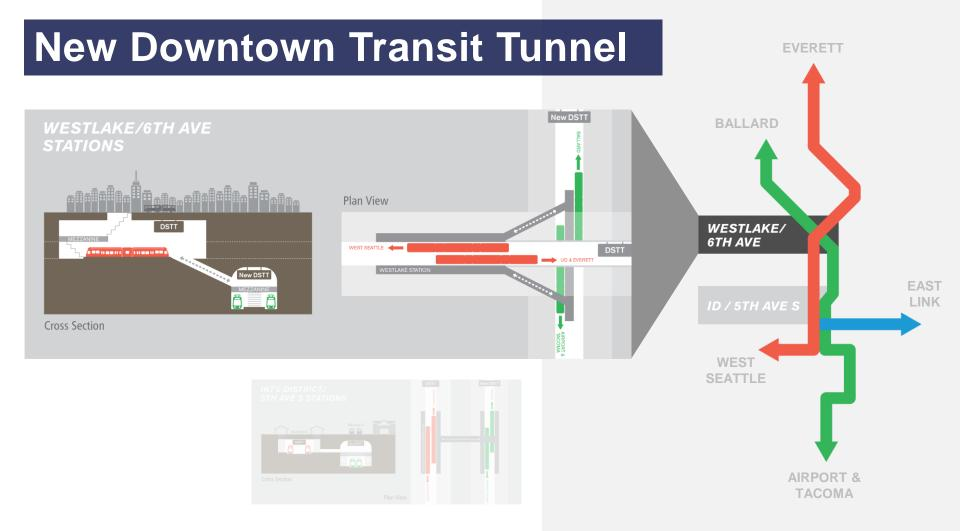
#### 2035 Ballard NW Market St N Salmon Bay Crossing (MOVABLE BRIDGE) W Dravus St Ō Interbay 15th Ave W (99) 5 Lake Union Smith Cove O Seattle South Center Lake Union 0 Denny Way **O** Denny Westlake 🦫 **O** Midtown Elliott Yesler Way Bay Int'l District/ Chinatown (90)

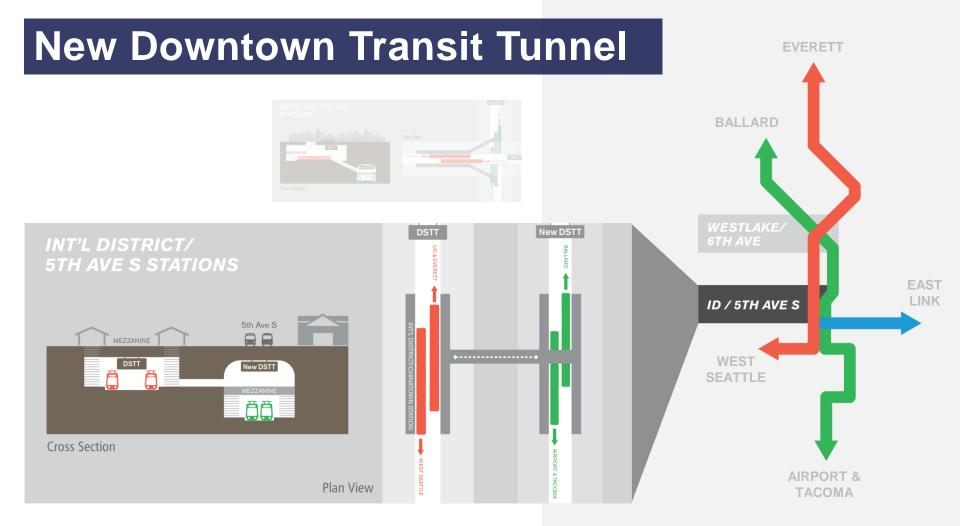
#### **Project Highlights:**

- Opening 2035
- Length: 7.1 miles
- Three elevated stations: Ballard, Interbay, Smith Cove
- Six tunnel stations: Seattle Center, South Lake Union, Denny, Westlake, Midtown, International District/Chinatown

**SOUNDTRANSIT** 

 New rail-only movable bridge over Salmon Bay





# West Seattle Link Extension schedule

Alternatives Development Late 2017-2019	Environmental Review 2019-2022	Final Design 2022-2025	Construction & Testing 2025-2030	Start of Service
Public involvemen	t		Safety education	
Alternatives development Board identifies preferred alternative	Draft EIS Final EIS Board selects project to be built Federal agency issues Record of Decision (ROD)			

**SoundTransit** 

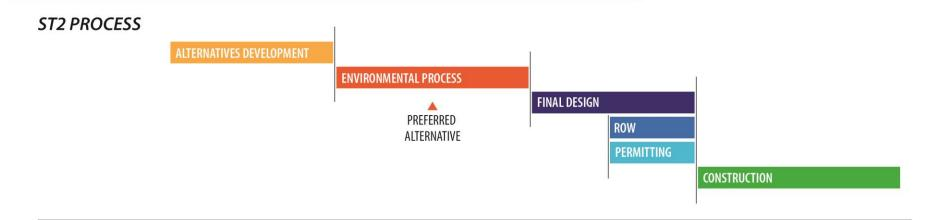
# **Ballard Link Extension schedule**

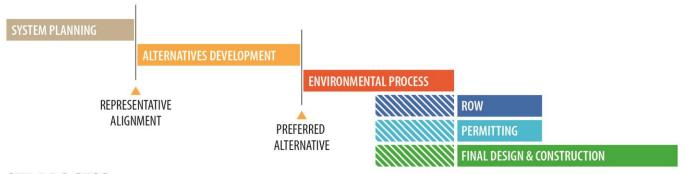


Alternatives Development Late 2017-2019	Environmental Review 2019-2022	Final Design 2023-2026	Construction & Testing 2027-2035	Start of Service
Public involvemen	t		Safety education	
Alternatives development Board identifies preferred alternative	Draft EIS Final EIS Board selects project to be built Federal agency issues Record of Decision (ROD)			

#### New approach to project development







ST3 PROCESS



### New approach to project development

Alternatives Development Late 2017-Early 2019	Environmental Review 2019-2022	Final Design 2023-2025*	Construction & Testing 2025-2030*	Start of Service
Public involvement			Safety education	
Identify preferred alternative early Access TOD	Identify project delivery method early Real estate acquisition plan			
		*Schedule for West Seattle to Downtown segment only		



# Communications and public involvement





Community engagement and Communications Plan



**Public Information Officer** 



Community meetings, Open Houses



Priority in Sound Transit **System Expansion Implementation Plan:** *"Enhance Sound Transit's commitment to partnership, community engagement, collaboration, transparency and accountability."* 





#### **Elected Leadership Group**

- Local elected officials
- Sound Transit Boardmembers







#### **Elected Leadership Group**

- Appoint Stakeholder Group members
- Review and endorse project timeline
- Recommend EIS alternatives
- Recommend preferred alternative
- Recommend project to be built



#### Present recommendations to Sound Transit Board



#### Stakeholder Group

- Transit riders
- Residents
- Business owners
- Major institutions
- Community organizations
- Members of the public







#### Stakeholder Group

- Highlight issues, trade-offs
- Recommend EIS alternatives
- Recommend preferred alternative
- Recommend project to be built



Present recommendations to Elected Leadership Group



#### **Interagency Group**

#### Agency technical staff:

- Sound Transit
- City
- County
- Transit agency
- State
- Federal







#### Interagency Group

- Examine and resolve technical issues
- Recommend issues for Elected and Stakeholder groups
- Recommend partnering and permitting agreement subjects









#### **Alternatives Development process**

Level 2 **Alternatives Development Alternatives Development** (Mid 2018)

DEIS **Alternatives Development** (Late 2018)

Preferred Alternative Early 2019

ST3 representative alignment

Public involvement

Level 1

(Early 2018)

Stakeholder input

Early feasibility studies

Level 1 alternatives

Stakeholder input

Early feasibility studies

Station planning

Level 2 alternatives

Stakeholder input

Additional technical analysis



#### Next steps

Initiate project development activities (underway)

**V** Initiate leadership groups (January)

**Initiate formal community engagement (January)** 

### **SoundTransit** Ride the wave

E

5

SOUNDTRANSIT

1-

O

SCUND TRANSIT

.

FLINK

G.

153B

-

⊭ () ⊕ Airport &